

9734 James Madison Hwy, Warrenton, Virginia, 20186 2 9734 James Madison Hwy, Warrenton, Virginia, 20186 Rings: 10, 20, 30 mile radii Prepared by Esri Latitude: 38.62944 Longitude: -77.80320

	10 miles	20 miles	30 miles
Census 2010 Summary			
Population	51,619	279,708	1,116,238
Households	18,254	94,822	377,747
Families	13,807	72,320	285,398
Average Household Size	2.81	2.93	2.92
Owner Occupied Housing Units	14,240	71,504	280,543
Renter Occupied Housing Units	4,014	23,318	97,204
Median Age	40.0	36.1	35.1
2021 Summary			
Population	58,932	330,822	1,325,748
Households	20,895	111,109	444,570
Families	15,640	83,970	333,317
Average Household Size	2.80	2.96	2.95
Owner Occupied Housing Units	16,542	86,271	338,277
Renter Occupied Housing Units	4,353	24,838	106,293
Median Age	41.6	37.9	36.9
Median Household Income	\$102,993	\$105,972	\$109,578
Average Household Income	\$127,581	\$133,052	\$142,566
2026 Summary			
Population	61,645	353,445	1,416,414
Households	21,876	118,419	473,344
Families	16,309	89,253	354,071
Average Household Size	2.80	2.97	2.96
Owner Occupied Housing Units	17,554	93,246	364,886
Renter Occupied Housing Units	4,322	25,173	108,458
Median Age	42.0	38.3	37.5
Median Household Income	\$109,119	\$112,491	\$117,451
Average Household Income	\$140,225	\$146,748	\$156,394
Trends: 2021-2026 Annual Rate			
Population	0.90%	1.33%	1.33%
Households	0.92%	1.28%	1.26%
Families	0.84%	1.23%	1.22%
Owner Households	1.19%	1.57%	1.53%
Median Household Income	1.16%	1.20%	1.40%

Source: U.S. Census Bureau, Census 2010 Summary File 1. Esri forecasts for 2021 and 2026.



9734 James Madison Hwy, Warrenton, Virginia, 20186 2 9734 James Madison Hwy, Warrenton, Virginia, 20186 Rings: 10, 20, 30 mile radii

Latitude: 38.62944 Longitude: -77.80320

Prepared by Esri

	10 miles		20 miles		30 miles	
2021 Households by Income	Number	Percent	Number	Percent	Number	Percent
<\$15,000	998	4.8%	4,694	4.2%	16,693	3.8%
\$15,000 - \$24,999	749	3.6%	4,019	3.6%	15,486	3.5%
\$25,000 - \$34,999	757	3.6%	4,875	4.4%	18,286	4.1%
\$35,000 - \$49,999	1,530	7.3%	7,997	7.2%	32,109	7.2%
\$50,000 - \$74,999	3,039	14.5%	14,410	13.0%	56,717	12.8%
\$75,000 - \$99,999	2,928	14.0%	14,888	13.4%	57,221	12.9%
\$100,000 - \$149,999	4,762	22.8%	25,949	23.4%	95,516	21.5%
\$150,000 - \$199,999	2,905	13.9%	14,803	13.3%	62,080	14.0%
\$200,000+	3,226	15.4%	19,462	17.5%	90,453	20.3%
Median Household Income	\$102,993		\$105,972		\$109,578	
Average Household Income	\$127,581		\$133,052		\$142,566	
Per Capita Income	\$45,342		\$44,734		\$47,872	
2026 Households by Income	Number	Percent	Number	Percent	Number	Percent
<\$15,000	880	4.0%	4,204	3.6%	14,908	3.1%
\$15,000 - \$24,999	673	3.1%	3,707	3.1%	14,250	3.0%
\$25,000 - \$34,999	703	3.2%	4,567	3.9%	17,282	3.7%
\$35,000 - \$49,999	1,419	6.5%	7,692	6.5%	30,684	6.5%
\$50,000 - \$74,999	2,925	13.4%	14,117	11.9%	55,110	11.6%
\$75,000 - \$99,999	3,014	13.8%	15,421	13.0%	58,785	12.4%
\$100,000 - \$149,999	5,051	23.1%	27,549	23.3%	101,327	21.4%
\$150,000 - \$199,999	3,476	15.9%	17,929	15.1%	75,016	15.8%
\$200,000+	3,735	17.1%	23,223	19.6%	105,972	22.4%
Median Household Income	\$109,119		\$112,491		\$117,451	
Average Household Income	\$140,225		\$146,748		\$156,394	
Per Capita Income	\$49,876		\$49,219		\$52,326	

Data Note: Income is expressed in current dollars.

Source: U.S. Census Bureau, Census 2010 Summary File 1. Esri forecasts for 2021 and 2026.

©2022 Esri Page 2 of 7



9734 James Madison Hwy, Warrenton, Virginia, 20186 2 9734 James Madison Hwy, Warrenton, Virginia, 20186 Rings: 10, 20, 30 mile radii

Latitude: 38.62944 Longitude: -77.80320

Prepared by Esri

951 25	, ,,	12 "		20 miles		
		10 miles			30 miles	
2010 Population by Age	Number	Percent	Number	Percent	Number	Percent
Age 0 - 4	3,220	6.2%	21,133	7.6%	83,157	7.4%
Age 5 - 9	3,831	7.4%	22,649	8.1%	86,602	7.8%
Age 10 - 14	4,084	7.9%	22,074	7.9%	85,839	7.7%
Age 15 - 19	3,710	7.2%	19,331	6.9%	79,978	7.2%
Age 20 - 24	2,493	4.8%	14,241	5.1%	66,641	6.0%
Age 25 - 34	5,226	10.1%	35,635	12.7%	154,451	13.8%
Age 35 - 44	7,316	14.2%	44,569	15.9%	174,874	15.7%
Age 45 - 54	9,086	17.6%	43,997	15.7%	177,386	15.9%
Age 55 - 64	6,475	12.5%	29,240	10.5%	117,136	10.5%
Age 65 - 74	3,627	7.0%	16,512	5.9%	56,480	5.1%
Age 75 - 84	1,862	3.6%	7,683	2.7%	24,844	2.2%
Age 85+	689	1.3%	2,643	0.9%	8,850	0.8%
2021 Population by Age	Number	Percent	Number	Percent	Number	Percent
Age 0 - 4	3,274	5.6%	21,922	6.6%	87,297	6.6%
Age 5 - 9	3,633	6.2%	23,675	7.2%	93,987	7.1%
Age 10 - 14	4,073	6.9%	24,697	7.5%	98,987	7.5%
Age 15 - 19	3,814	6.5%	21,343	6.5%	86,165	6.5%
Age 20 - 24	2,956	5.0%	16,660	5.0%	73,976	5.6%
Age 25 - 34	6,888	11.7%	42,921	13.0%	184,321	13.9%
Age 35 - 44	7,249	12.3%	46,898	14.2%	192,828	14.5%
Age 45 - 54	7,906	13.4%	44,046	13.3%	176,814	13.3%
Age 55 - 64	8,970	15.2%	41,819	12.6%	167,002	12.6%
Age 65 - 74	6,134	10.4%	29,094	8.8%	107,081	8.1%
Age 75 - 84	2,977	5.1%	13,471	4.1%	43,823	3.3%
Age 85+	1,059	1.8%	4,277	1.3%	13,466	1.0%
2026 Population by Age	Number	Percent	Number	Percent	Number	Percent
Age 0 - 4	3,433	5.6%	23,806	6.7%	94,962	6.7%
Age 5 - 9	3,757	6.1%	24,906	7.0%	98,108	6.9%
Age 10 - 14	3,956	6.4%	24,735	7.0%	98,873	7.0%
Age 10 - 14 Age 15 - 19	3,710	6.0%	22,070	6.2%	90,774	6.4%
Age 13 - 19 Age 20 - 24	2,770	4.5%	16,424	4.6%	72,870	5.1%
-						
Age 25 - 34	7,188	11.7%	46,349	13.1%	196,776	13.9%
Age 35 - 44	8,387	13.6%	53,105	15.0%	217,108	15.3%
Age 45 - 54	7,369	12.0%	42,579	12.0%	176,729	12.5%
Age 55 - 64	8,714	14.1%	42,035	11.9%	165,876	11.7%
Age 65 - 74	7,096	11.5%	33,515	9.5%	125,361	8.9%
Age 75 - 84	3,971	6.4%	18,562	5.3%	62,365	4.4%
Age 85+	1,293	2.1%	5,359	1.5%	16,609	1.2%

Source: U.S. Census Bureau, Census 2010 Summary File 1. Esri forecasts for 2021 and 2026.



9734 James Madison Hwy, Warrenton, Virginia, 20186 2 9734 James Madison Hwy, Warrenton, Virginia, 20186 Rings: 10, 20, 30 mile radii Prepared by Esri Latitude: 38.62944 Longitude: -77.80320

3 , ,						
	10 mile	les 20 miles		s	30 mile	S
2010 Race and Ethnicity	Number	Percent	Number	Percent	Number	Percent
White Alone	43,640	84.5%	204,873	73.2%	737,163	66.0%
Black Alone	4,543	8.8%	32,289	11.5%	157,041	14.1%
American Indian Alone	177	0.3%	1,246	0.4%	4,726	0.4%
Asian Alone	689	1.3%	14,603	5.2%	106,387	9.5%
Pacific Islander Alone	36	0.1%	267	0.1%	1,186	0.1%
Some Other Race Alone	1,236	2.4%	16,200	5.8%	63,595	5.7%
Two or More Races	1,297	2.5%	10,230	3.7%	46,142	4.1%
Hispanic Origin (Any Race)	3,139	6.1%	37,697	13.5%	155,111	13.9%
2021 Race and Ethnicity	Number	Percent	Number	Percent	Number	Percent
White Alone	48,526	82.3%	226,099	68.3%	791,575	59.7%
Black Alone	4,727	8.0%	38,370	11.6%	196,208	14.8%
American Indian Alone	226	0.4%	1,552	0.5%	5,632	0.4%
Asian Alone	1,104	1.9%	23,190	7.0%	164,600	12.4%
Pacific Islander Alone	52	0.1%	409	0.1%	1,638	0.1%
Some Other Race Alone	2,136	3.6%	25,190	7.6%	95,583	7.2%
Two or More Races	2,162	3.7%	16,013	4.8%	70,512	5.3%
Hispanic Origin (Any Race)	5,668	9.6%	60,753	18.4%	236,820	17.9%
2026 Race and Ethnicity	Number	Percent	Number	Percent	Number	Percent
White Alone	49,873	80.9%	233,058	65.9%	802,183	56.6%
Black Alone	4,735	7.7%	41,203	11.7%	215,958	15.2%
American Indian Alone	259	0.4%	1,689	0.5%	5,996	0.4%
Asian Alone	1,386	2.2%	27,743	7.8%	195,835	13.8%
Pacific Islander Alone	62	0.1%	484	0.1%	1,848	0.1%
Some Other Race Alone	2,664	4.3%	29,977	8.5%	111,496	7.9%
Two or More Races	2,666	4.3%	19,291	5.5%	83,097	5.9%
Hispanic Origin (Any Race)	7,122	11.6%	73,261	20.7%	278,055	19.6%

Source: U.S. Census Bureau, Census 2010 Summary File 1. Esri forecasts for 2021 and 2026.

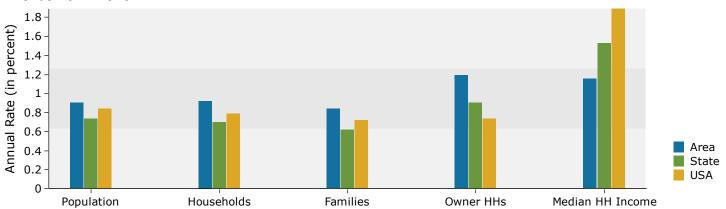


9734 James Madison Hwy, Warrenton, Virginia, 20186 2 9734 James Madison Hwy, Warrenton, Virginia, 20186 Rings: 10, 20, 30 mile radii

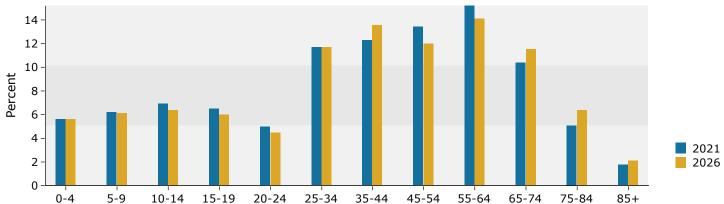
Prepared by Esri Latitude: 38.62944 Longitude: -77.80320

10 miles

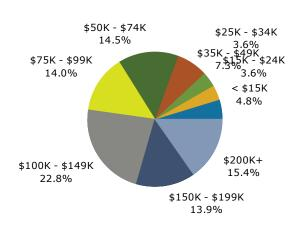




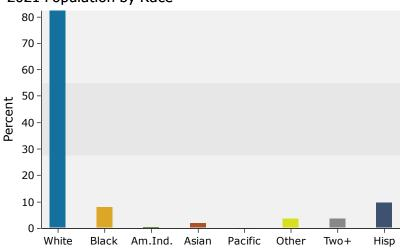
Population by Age



2021 Household Income



2021 Population by Race



Source: U.S. Census Bureau, Census 2010 Summary File 1. Esri forecasts for 2021 and 2026.

© 2022 Esri Page 5 of 7

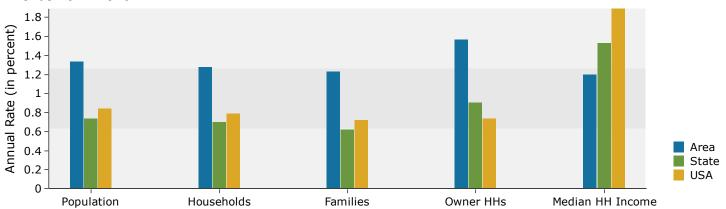


9734 James Madison Hwy, Warrenton, Virginia, 20186 2 9734 James Madison Hwy, Warrenton, Virginia, 20186 Rings: 10, 20, 30 mile radii

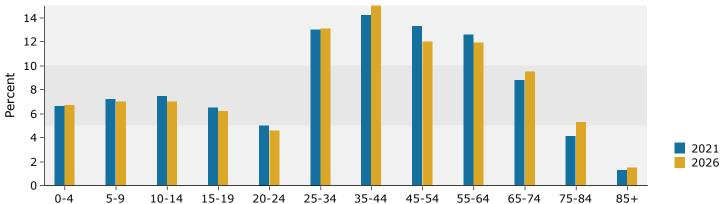
Prepared by Esri Latitude: 38.62944 Longitude: -77.80320

20 miles

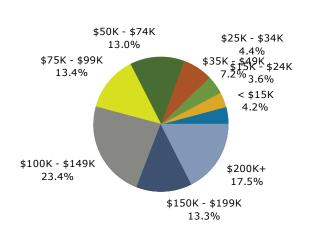




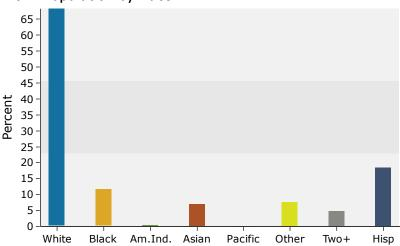
Population by Age



2021 Household Income



2021 Population by Race



Source: U.S. Census Bureau, Census 2010 Summary File 1. Esri forecasts for 2021 and 2026.

©2022 Esri Page 6 of 7

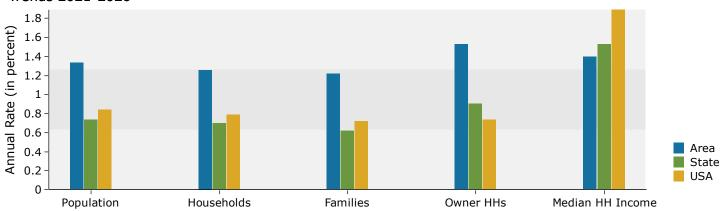


9734 James Madison Hwy, Warrenton, Virginia, 20186 2 9734 James Madison Hwy, Warrenton, Virginia, 20186 Rings: 10, 20, 30 mile radii

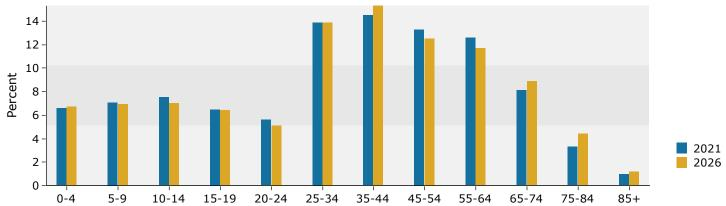
Prepared by Esri Latitude: 38.62944 Longitude: -77.80320

30 miles

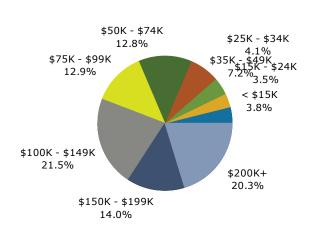




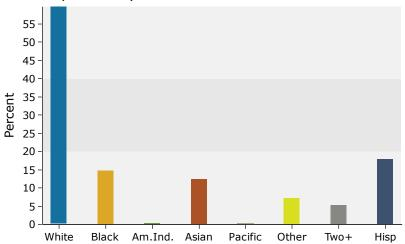
Population by Age



2021 Household Income



2021 Population by Race



Source: U.S. Census Bureau, Census 2010 Summary File 1. Esri forecasts for 2021 and 2026.

© 2022 Esri Page 7 of 7